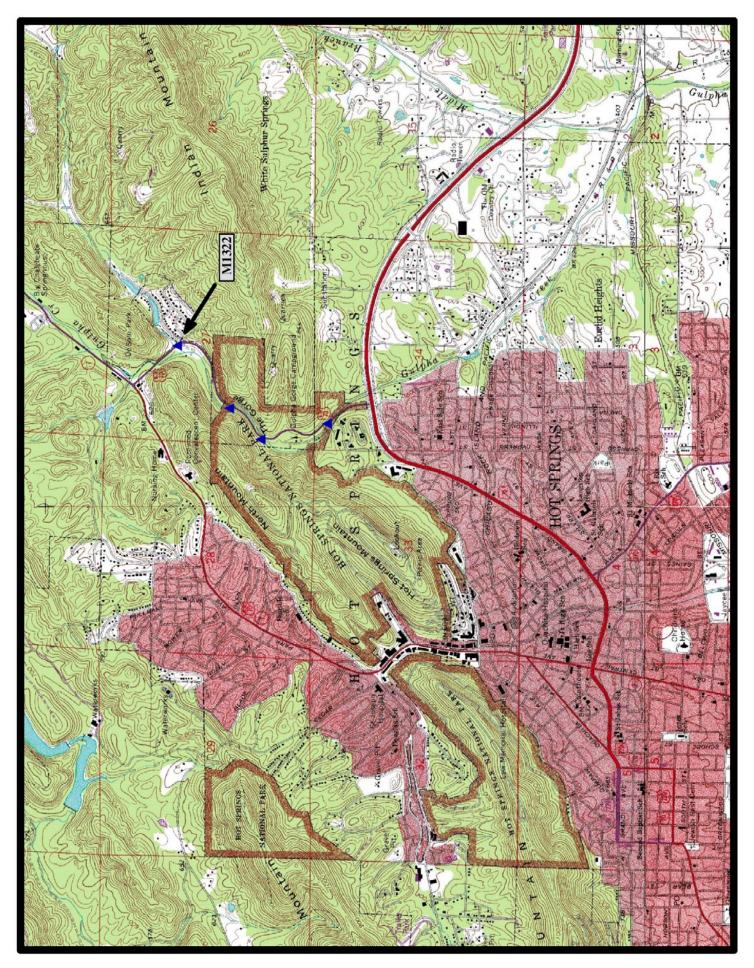


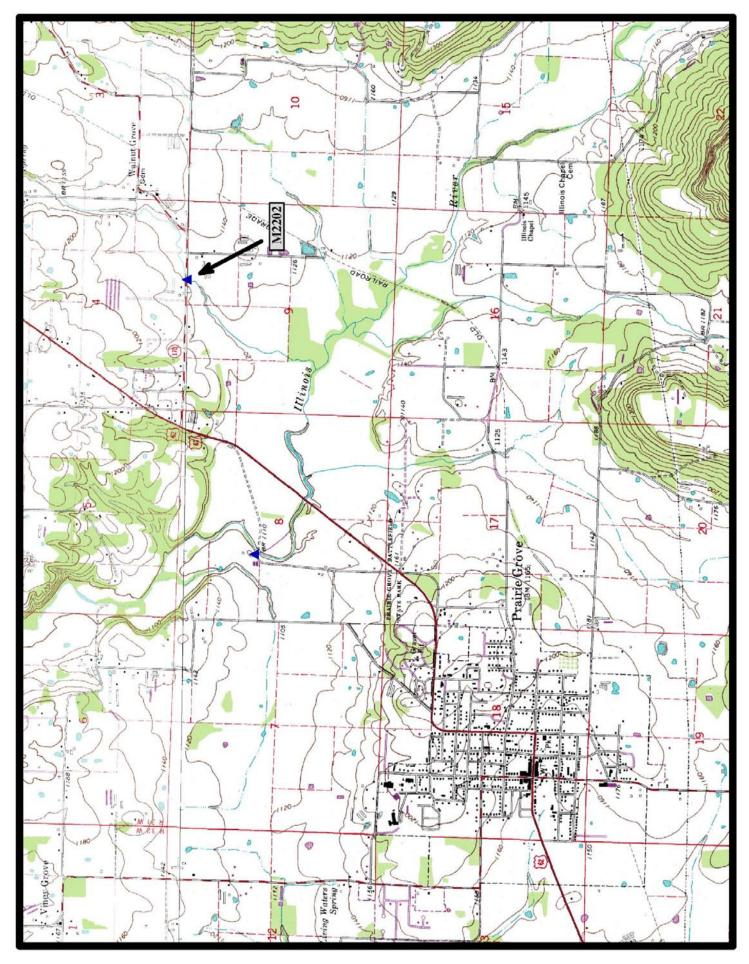
HISTORIC BRIDGE #M1322 US HIGHWAY 70B GARLAND COUNTY CONCRETE ARCH, DECK - CLOSED SPANDREL CROSSES - GULPHA CREEK DATE OF CONSTRUCTION – 1938 BUILDER - WORKS PROGRESS ADMINISTRATION (WPA) HISTORIC BRIDGE INVENTORY DATE - 2005 SHPO NUMBER – GA0245 HAER NUMBER - AR-105 DATE LISTED ON NATIONAL REGISTER -LAT,/LONG. 34:31:56.98, -93:01:41.26



Hot Springs North & South 7.5 min. Quads

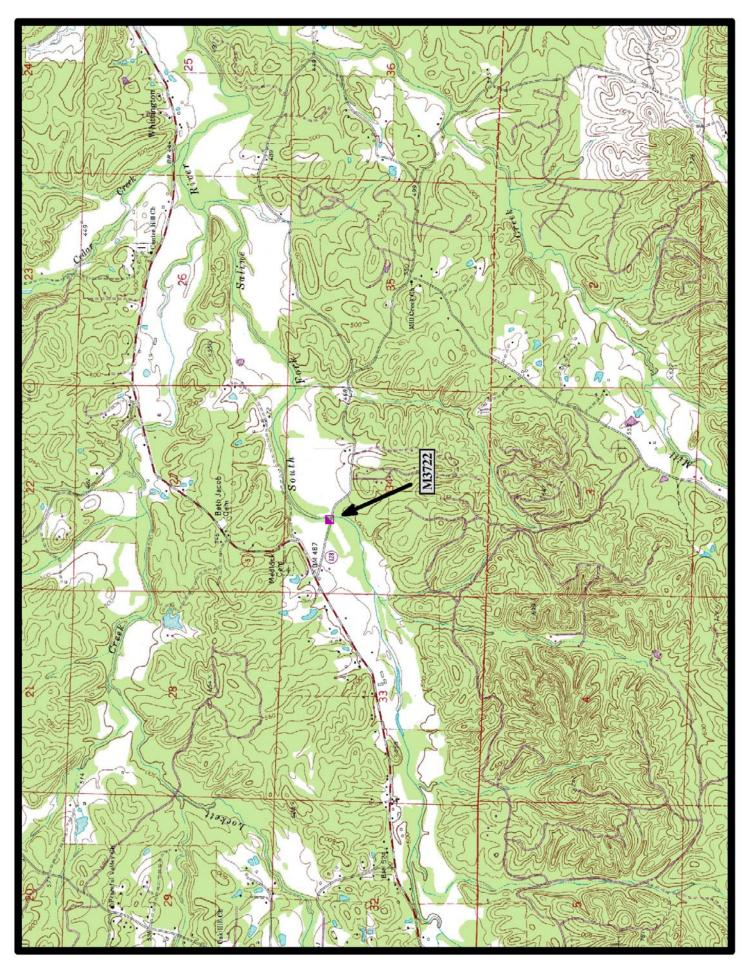


HISTORIC BRIDGE #M2202 STATE HIGHWAY 170 WASHINGTON COUNTY CONCRETE ARCH, DECK - CLOSED SPANDREL CROSSES - LITTLE RED RIVER DATE OF CONSTRUCTION – 1923 BUILDER - LUTEN BRIDGE COMPANY, KNOXVILLE, TN HISTORIC BRIDGE INVENTORY DATE - 2005 SHPO NUMBER – WA0962 HAER NUMBER -DATE LISTED ON NATIONAL REGISTER -LAT./LONG. 36:00:02.86, -94:16:21.95






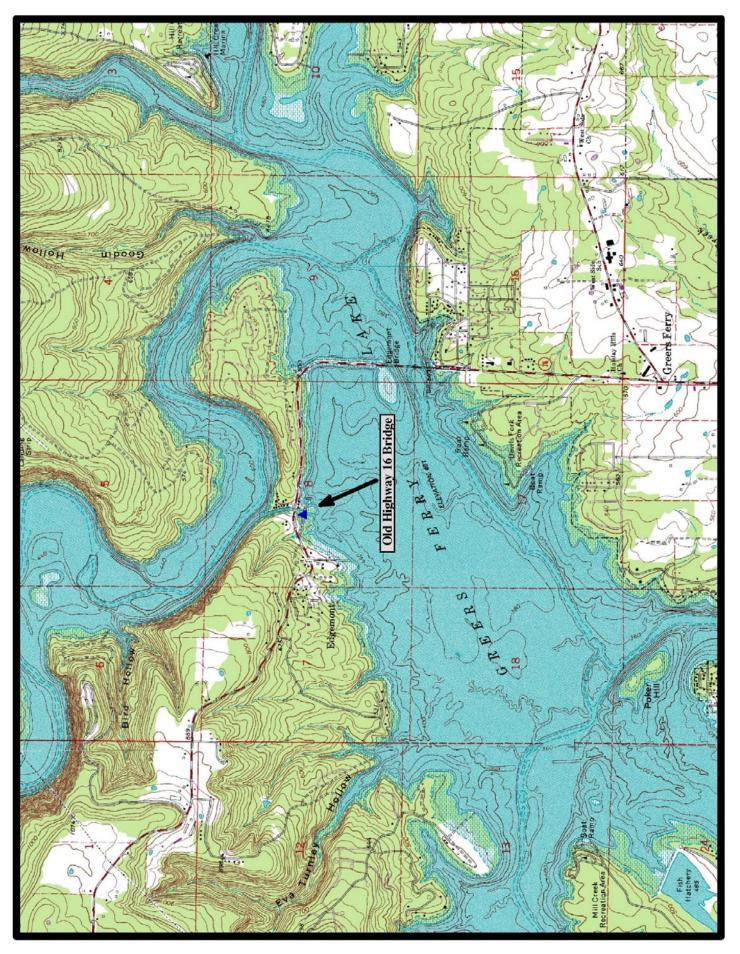
PRESERVED HISTORIC BRIDGE #M3722 REPLACED SECTION STATE HIGHWAY 128 GARLAND COUNTY CONCRETE ARCH, DECK - CLOSED SPANDREL CROSSES - SOUTH FORK SALINE RIVER DATE OF CONSTRUCTION – 1928 BUILDER - GARLAND COUNTY WORK CREW HISTORIC BRIDGE INVENTORY DATE - 1987 SHPO NUMBER – GA0008 HAER NUMBER - AR-27 DATE LISTED ON NATIONAL REGISTER - 4/9/1990 LAT./LONG. 34:36:12.09, -92:55:21.33




◀



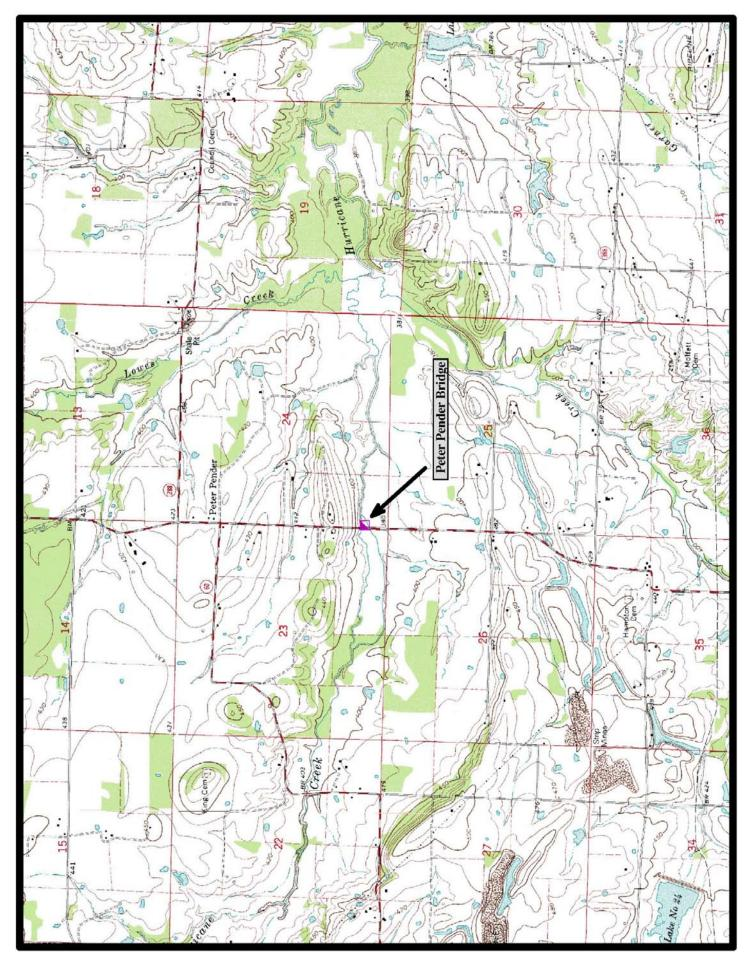
HISTORIC BRIDGE - #01308 OLD HIGHWAY 16 CLEBURNE COUNTY CONCRETE ARCH, DECK - CLOSED SPANDREL CROSSES - DEVIL'S FORK DATE OF CONSTRUCTION – 1935 BUILDER - O. B. ROBBINS, HEBER SPRINGS, AR HISTORIC BRIDGE INVENTORY DATE - 2005 SHPO NUMBER – CE0025 HAER NUMBER -DATE LISTED ON NATIONAL REGISTER -LAT./LONG. 35:36:08.52, -92:11:16.96



Greers Ferry 7.5 min. Quad

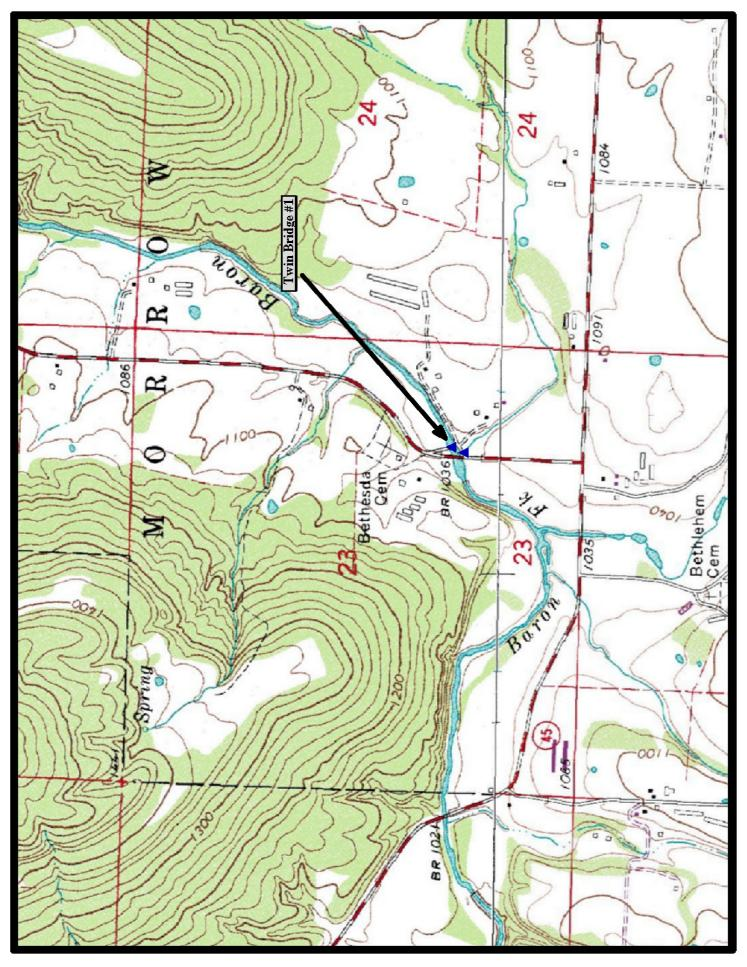


PRESERVED HISTORIC BRIDGE - PETER PENDER BRIDGE FIELD NEXT TO STATE HIGHWAY 41 FRANKLIN COUNTY CONCRETE ARCH, DECK - CLOSED SPANDREL CROSSES - HURRICANE CREEK DATE OF CONSTRUCTION – UNKNOWN BUILDER - UNKNOWN HISTORIC BRIDGE INVENTORY DATE - 2005 SHPO NUMBER – FR0002 HAER NUMBER -DATE LISTED ON NATIONAL REGISTER -LAT./LONG. 35:20:59.31, -93:56:01.83





HISTORIC BRIDGE - TWIN BRIDGE #1 COUNTY ROAD 3412 WASHINGTON COUNTY CONCRETE ARCH, DECK - CLOSED SPANDREL CROSSES - BARON CREEK DATE OF CONSTRUCTION – 1922 BUILDER - LUTEN BRIDGE COMPANY, KNOXVILLE, TN HISTORIC BRIDGE INVENTORY DATE - 1995 SHPO NUMBER – WA0772 HAER NUMBER - AR-69 DATE LISTED ON NATIONAL REGISTER - 3/7/1994 LAT./LONG. 35:52:35.84, -94:27:13.07





HISTORIC BRIDGE - TWIN BRIDGE #2 COUNTY ROAD 3412 WASHINGTON COUNTY CONCRETE ARCH, DECK - CLOSED SPANDREL CROSSES - TRIBUTARY OF BARON CREEK DATE OF CONSTRUCTION – 1922 BUILDER - LUTEN BRIDGE COMPANY, KNOXVILLE, TN HISTORIC BRIDGE INVENTORY DATE - 1995 SHPO NUMBER – WA0773 HAER NUMBER - AR-69 DATE LISTED ON NATIONAL REGISTER - 3/7/1994 LAT./LONG. 35:52:34.39, -94:27:13.78

